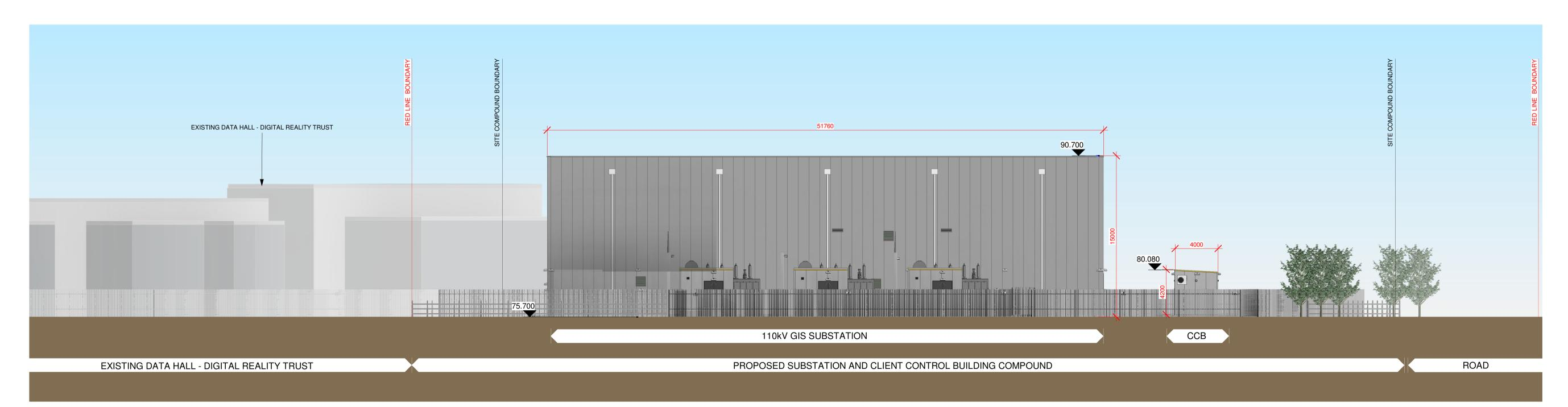
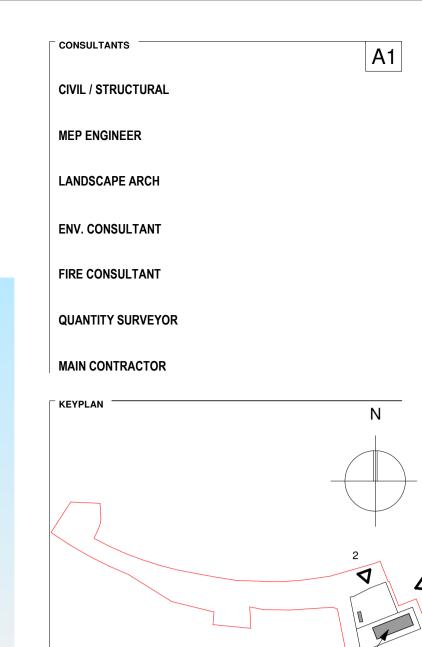
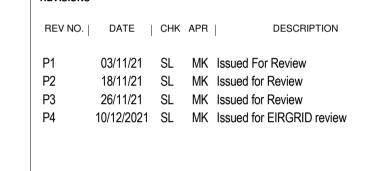


1 1009 Contiguous Elevation - East



2 1009 Contiguous Elevation - North





110kV GIS Substation -



## KAVANAGH TUITE ARCHITECTS TERMINUS MILLS CLONSKEAGH ROAD DO6 XD37 IRELAND T: +353 1 2188500 MAIL@KAVANAGHTUITE.IE FILE NAME GIS -KT -ZO -ZZ -DR-A - 1009 - P4 PROJECT: Kilcarbery 110kV Substation & MV Client Compound PROJECT NO. GIS TITLE: Contiguous Elevations

DATE: 12/10/21 SCALE:

DATE: 12/10/21 SCALE: As indicated

DRAWN BY: SL APPR BY: MK

DWG NO. REV.

1009 F

DO NOT SCALE FROM THIS DRAWING. WORK TO WRITTEN DIMENSIONS ONLY; THE CONTRACTOR IS REQUIRED TO CHECK ALL DIMENSIONS ON SITE.

ANY DISCREPANCY TO BE NOTIFIED TO THE ARCHITECT; THIS DRAWING IS TO BE READ IN CONJUNCTION WITH RELEVANT CONSULTANTS' DRAWINGS AND SCHEDULES;
THIS DRAWING IS COPYRIGHT OF KAVANAGH TUITE LIMITED.